Impacts of grips and re-wetting on Welsh blanket bog

Mike Morris LIFE Moorland Project Manager







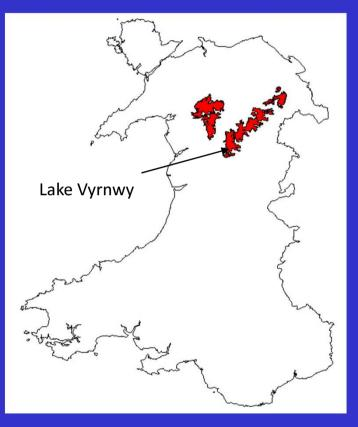








The study site



Lake Vyrnwy catchment:

- 10,000 ha

- approx. 4,800 ha blanket bog
- upland areas were drained in 1950-70s
- Special Area of Conservation (Habitats Directive)
- blanket bog in 'unfavourable' condition due to drainage & historic overgrazing & burning

- Lake is water supply to Liverpool

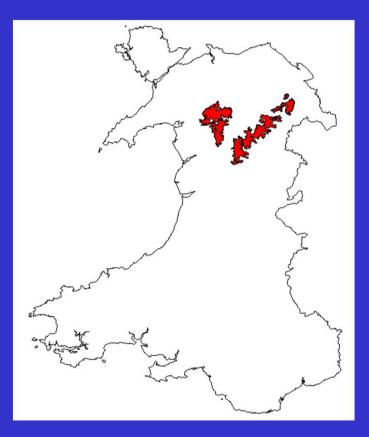
-Upland areas are hill farmed by the Royal Society for the Protection of Birds (low levels, April-Oct only)

The project aims

• Restore damaged blanket bog to 'favourable' condition -Blocking drainage ditches across a large upland catchment -Removal of self-seeding non-native species •Structure restoration to provide experimental conditions -4 sub-catchments, blocked sequentially 1 per winter -Longitudinal (before/after) data per sub-catchment -Experiment/Control data between sub-catchments • Research targeted to address stakeholder concerns & project priorities. -Recovery of vegetation? -Recovery of conditions for vegetation (higher, stable water tables)? -Effects on organic carbon release & discharge water colour? -Implications for flood risk management?




The study site

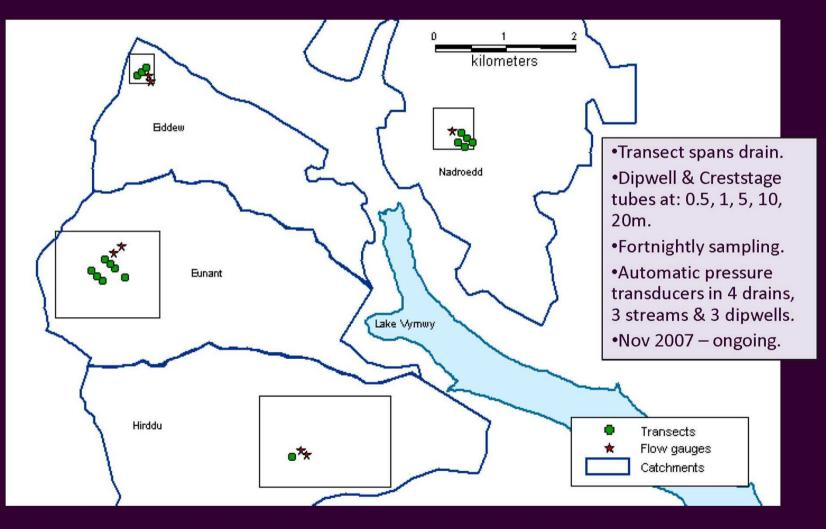


Local farming concerns

- Traditional farming methods
- Ground will become too wet
- Stock loss in wetter areas
- Increase in parasites



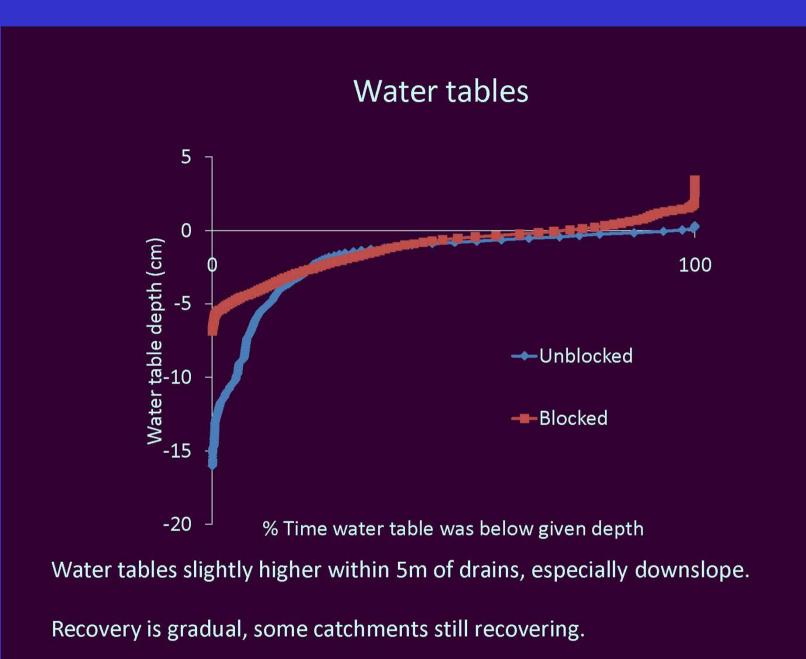
Field methods

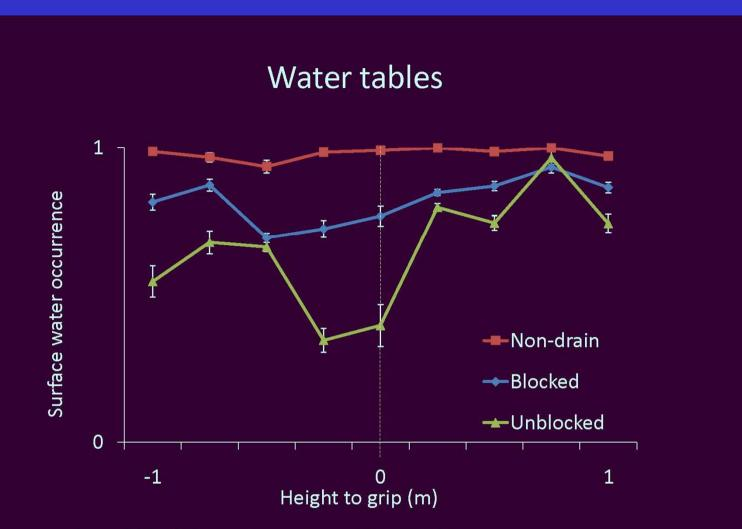


Analyses

- Water tables and surface water
 - Full AICc-based model selection & model averaging (Burnham & Anderson 2004).
 - Testing for effect of drain blocking whilst controlling for other influences (rainfall, local topography etc).

- Discharge rates
 - Polynomial Distributed Lag Regressions
 - Testing for effect of blocking whilst controlling for lagged effects of rainfall & season & non-independence of timeseries data.

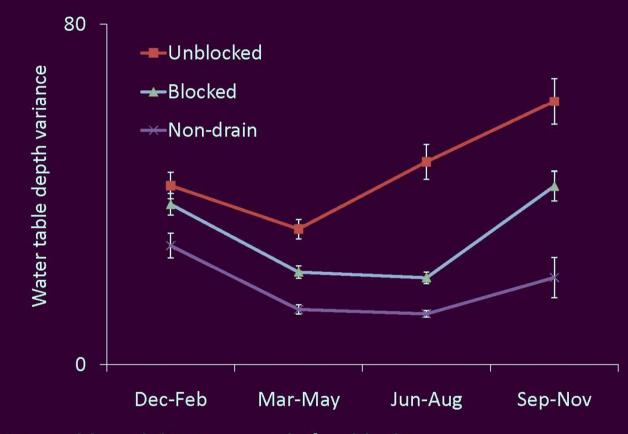




Dry zone downhill of drains is removed by blocking.

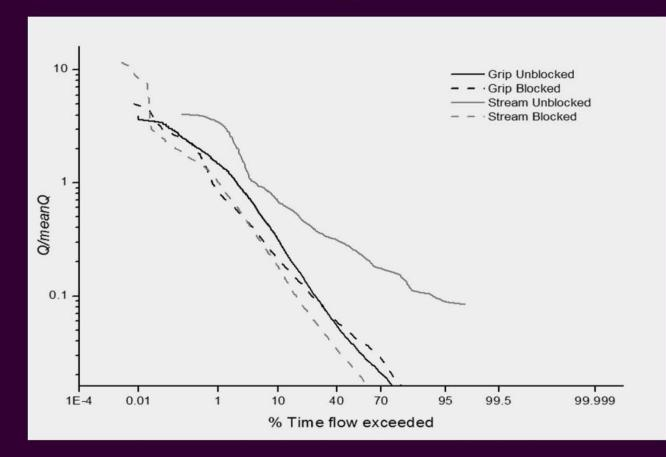
Surface water increases slightly overall

Water table stability

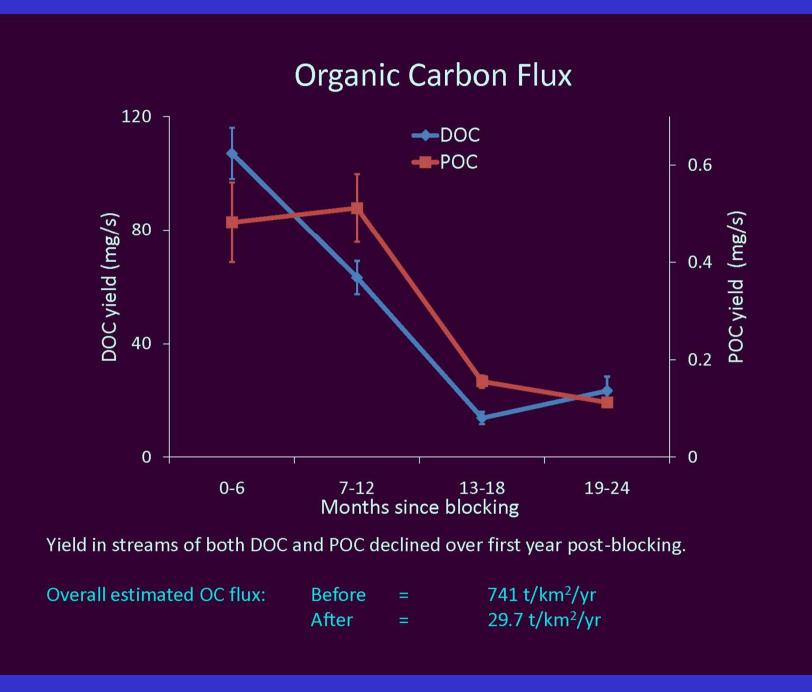


Water table stability increased after blocking.

Discharge rates



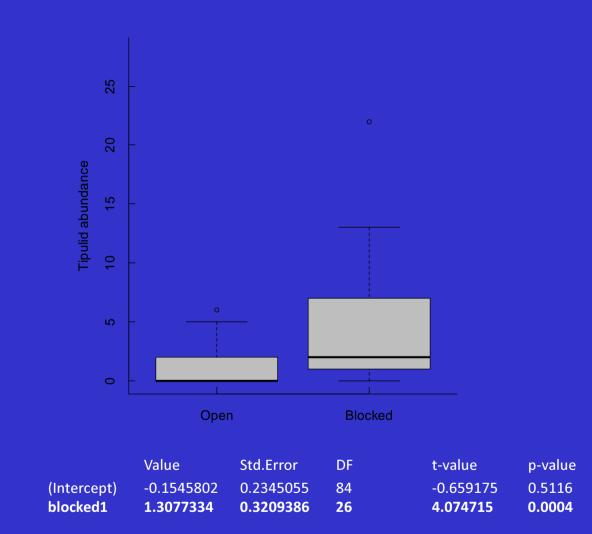
After blocking, mean discharge and time at peak flows declines in both drains and streams.



Summary

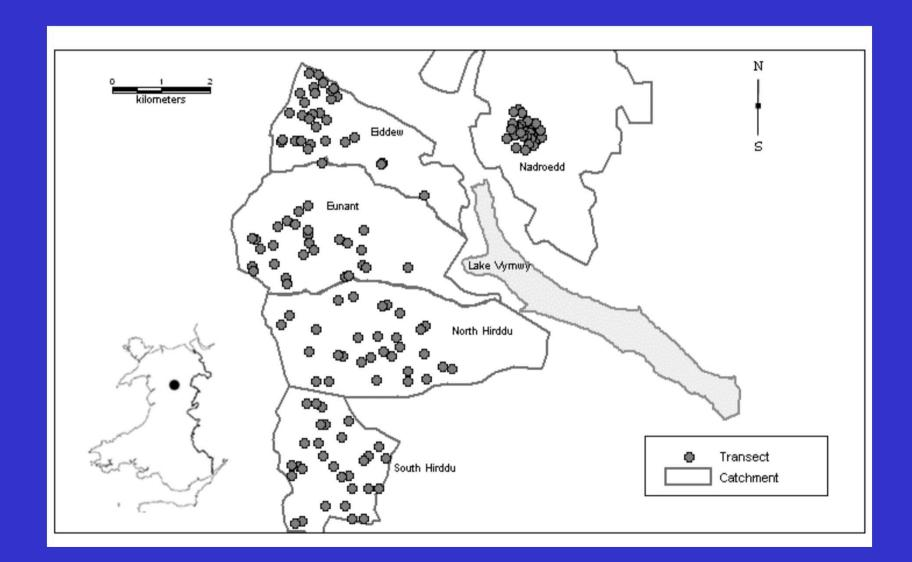
- Reduction/removal of dry zone adjacent to drains.
- Increased stability of water tables.
- Decreased discharge rates and flashiness, even in streams.
- Recovery is gradual.
 - Increased retention of rainwater.
 - Increase in overland flow & therefore slower release.
- Improved conditions for vegetation?
- \Rightarrow
- Reduction in organic carbon release/water colour?
- Implications for downstream flood risk management.

Invertebrate surveys



i.e. in simple blocked vs open comparison, blocked has significantly more tipulids

Vegetation field methods





LIFE Vegetation Monitoring

- 30 fixed transects with 10 1m² quadrats each
- Quadrats were 50:50 on grip/non-grip areas

Within each quadrat the following was recorded:

- Species composition, abundance, height and structure measures
- Evidence of grazing/sheep presence
- Depth of peat
- Location, altitude, aspect
- Area of heather mowing
- Area of ditch blocking waste material



Summary

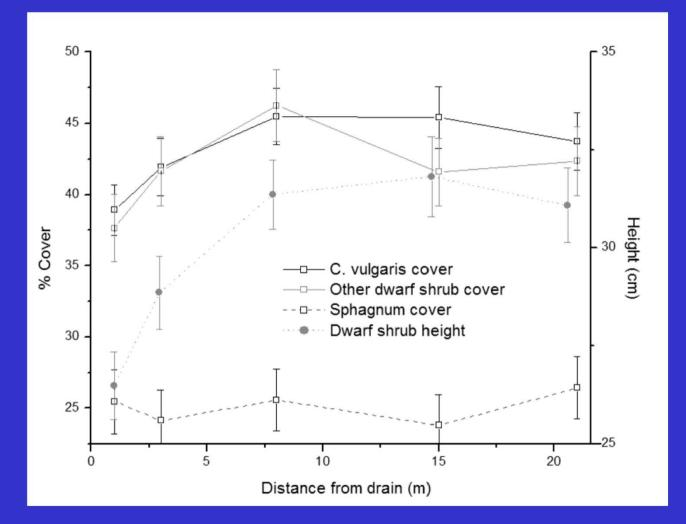
- Vegetation
 - Grips have not, overall, been successful in drying areas to match surrounding habitats
 - At individual grip scales, there is evidence of a 'drying zone' (key blanket bog species lower abundance within 15m of grip)
- Sheep
 - Sheep presence was strongly linked to drier areas
 - Sheep largely avoid areas of drained bog
 - Greater grazing pressure directly adjacent to grips.



Local farming concerns

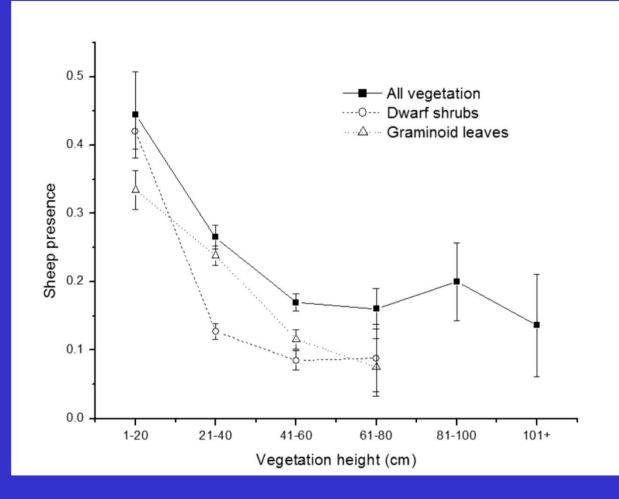
- Traditional farming methods
 - Upland draining
 - High stocking rates
 - Liming
 - Removal of cattle/ponies

Drain impacts



Graminoid species height lower close to drain Weak decline in Sphagnum species nearer drains

Sheep presence



Sheep presence associated with shorter vegetation and Graminoid abundance Lower C. vulgaris and other dwarf shrubs cover with sheep presence



Local farming concerns

- Ground will become too wet
 - Stock loss
 - Reduction in grazing levels
 - Loss of income

physical geography at atmosphere.

Peter Jones, CCW peatland ecolopist, and Prof Andy Baird at the Cors Fochno peat bog near Borth, Ceredigion

e they want us start growing rice Flooded mountains will become paddyfields fear

/ ANDREW FORGRAVE Iral Affairs Editor

http

MAJOR project to reverse decades of plands drainage will get under way inorth Wales this spring.

Reflooding the vast Migneint range. blocking drainage ditches, is aimed preventing downstream deluges in e Conwy valley.

It is also part of landowner the stional Trust's contribution towards itigating the effects of climate ange by increasing carbon storage in e Welsh uplands.

The Migneint - the second largest 2a of blanket bog in North Wales ter Berwyn - is the main source of ster for the Conwy valley, which in cent years has been beset by winter юds

Land managers hope to trap more

water in the Migneint by sealing up drainage ditches, or "grips", dug by post-war sheep farmers to improve grazing.

Trystan Edwards, the trust's farm and countryside adviser, said: "We'll be using brash bales from conifer clearance sites on the Ysbyty estate to seal the drains and encourage their silting up.

"It's too early to say what the overall impact will be but it is likely to have a significant effect on down-stream flooding problems in the Conwy vallev."

Initial trials will assess the project's impact on wildlife and vegetation - the Migneint is an important site for hen

harrier breeding and Sphagnum mosses.

If positive, reflooding work will be extended to neighbouring areas and to other parts of Wales.

It is being backed by the Rhaglen Tir Eryri management scheme. The Trust will also be seeking support from the st tenant farmers on its 20,000-acre Ysbyty estate.

Mr Edwards added: "It's not all bad news for them. Some grips are a real menace to livestock: over time they have deepened and, when covered by a thin layer of heath, sheep can easily fall to their deaths."

But not all sheep graziers are happy at the prospect of seeing 60 years of land reclamation reversed.

Last year North Wales Police investigated reports from the Countryside Council for Wales that drainage work was being carried out on the Migneint-Arenig-Dduallt SSSI without consent.

Bryn Williams, vice-chairman of the Migneint Graziers Association, said he was unaware of the plans.

He said: "I imagine many of our members would be against such a scheme.

"I'm all in favour of efforts to prevent flooding in the Conwy and other valleys, but this sounds a bit extreme.

"Even if just few ditches are blocked. it will make the whole area wetter. making it more difficult for livestock

and increasing fluke problems.

"Maybe they want us to start growing rice."

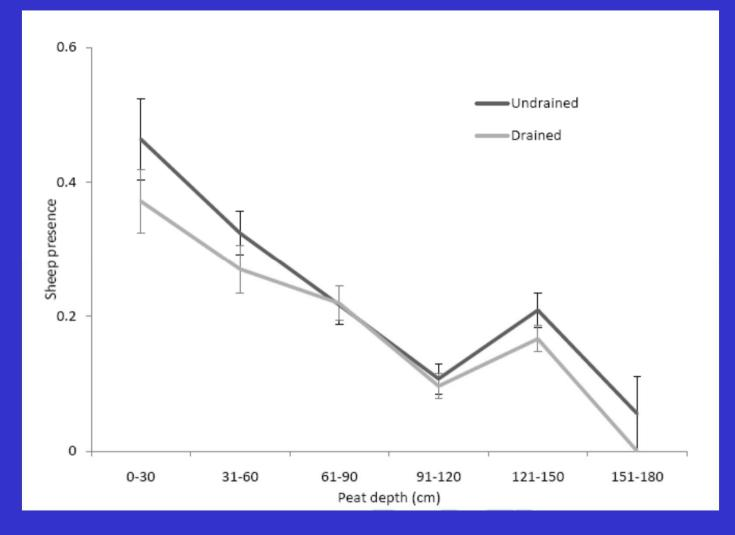
The Migneint project comes on the heels of a related scheme on common land between Conwy and Capel Curig.

In late 2004, 22 members of the Abergwyngregyn & Llanfairfechan Grazing Association signed an agreement to stop grazing 2,800ha of the mountain during the winter months.

It is hoped the scheme will improve upland habitats and reduce valley flooding.

farming@dailypost.co.uk

Sheep presence



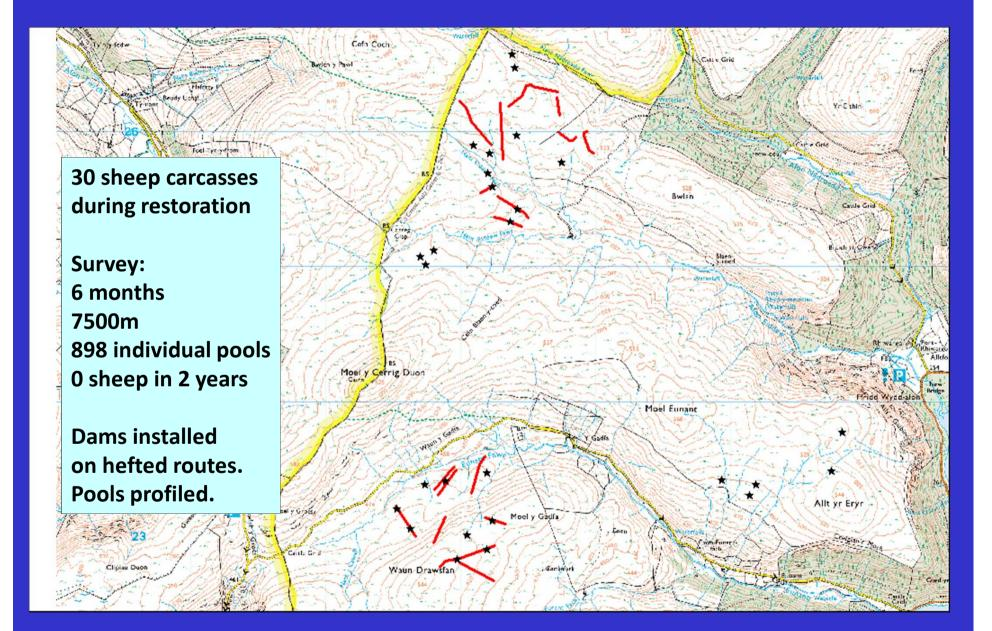
Drained areas have 5-33cm deeper peat Sheep presence lower in drained areas



Local farming concerns

• Stock loss in wetter areas

- Stock becoming stuck
- Stock loss in grips vs newly created wetter areas







April 2007



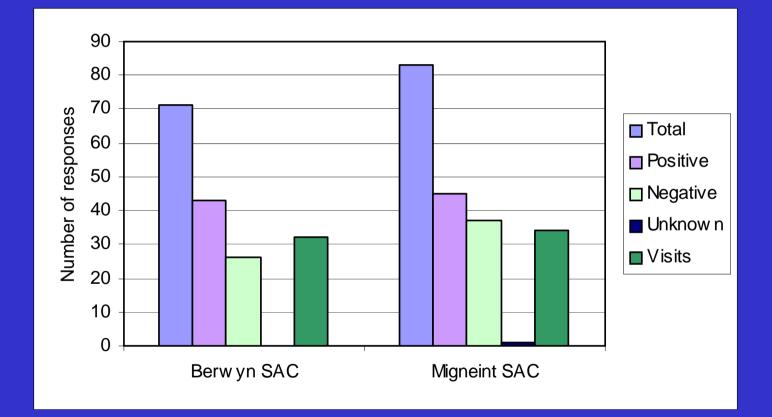


Local farming concerns

- Increase in parasites
 - Tick (*Ixodes ricinus*)
 - i. April & August surveying
 - ii. Two catchments
 - Liver fluke (*Fasciola hepatica*)
 - i. Random surveying of bog pools



Farming response

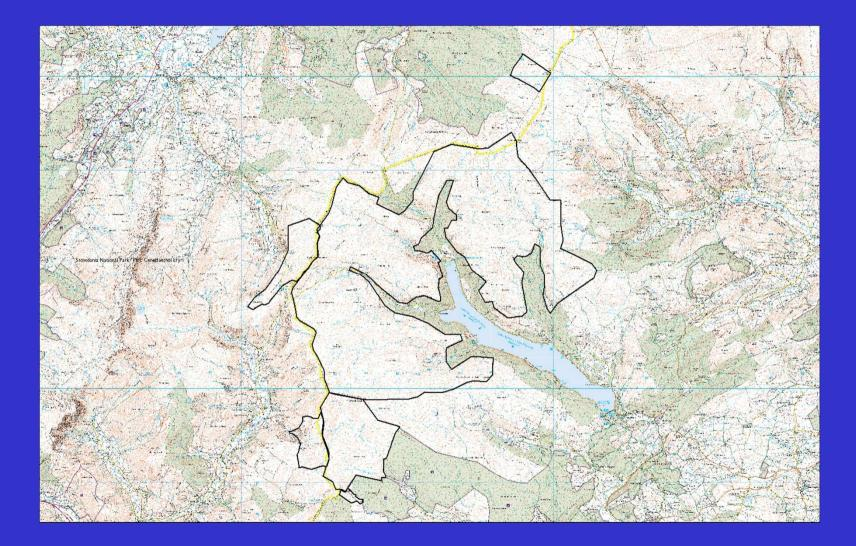


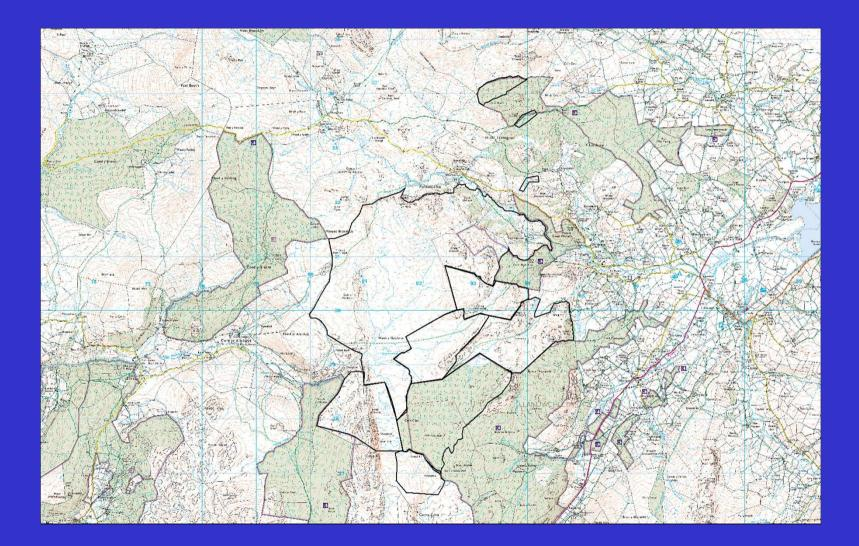


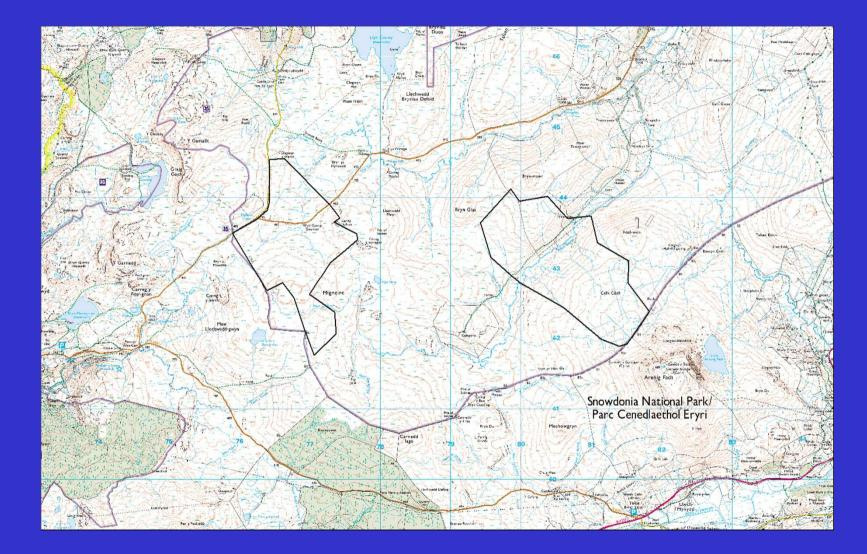
Impacts on farming

- True impacts of drains
- Stock loss
- Parasites

Nine private landowner agreements
 Extra 1000 ha blanket bog restoration







Acknowledgements

Thanks to

Lorraine Wilson, Matthew Carroll, Joe Holden, Alona Armstrong, Jared Wilson, Ian Johnstone, Fiona Walker, Jude Lane, ECUS Ltd

> EU LIFE-Nature Fund and project partners (RSPB, CCW, EAW, FCW)

www.blanketbogswales.org















"If your ankles get wet, that's a bog", said Eeyore.
"I see", said Pooh.
"Whereas", continued Eeyore, "if you sink in up to your neck, that's a swamp".
AA Milne

